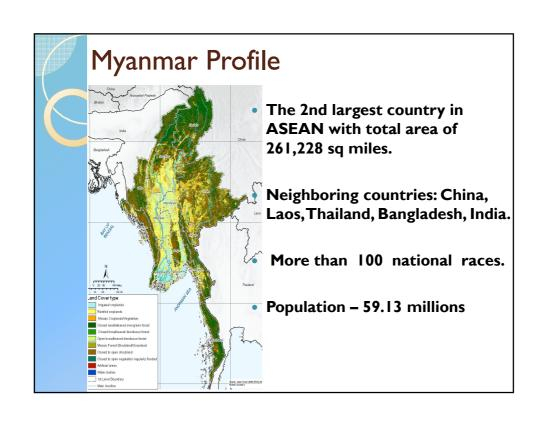




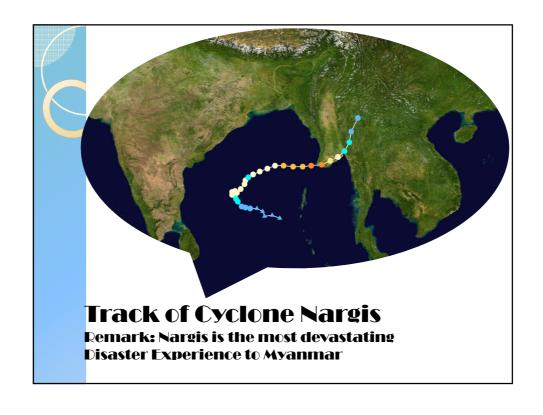


# Myanmar Responses to Natural Disasters

Presented by Mr.Than Htut Swe, Director Relief and Resettlement Department Republic of Union of Myanmar

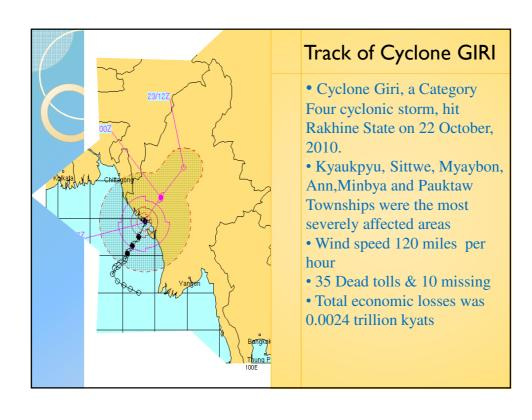









# THE IMPACTS OF NARGIS SEVERELY AFFECTED 2.4MILLIONS DEATH TOLLS 84,537 MISSING 53,836 SCHOOLS 3,912 HEALTH FACILITIES 630 HOUSE 800,000 TOTAL LOSSES 11.7 TRILLIONS KYATS







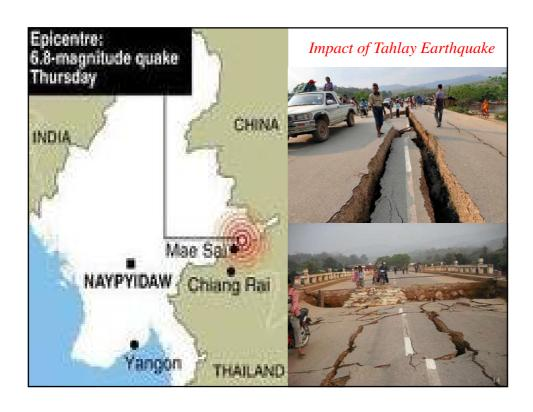
	Emergency Cyclone GIRI Responses by MSWRR		s by	
No.	Vehicle	Times	Items	Tons
ı	Myanmar Air Way	I	Foodstuff and Tarpaulin	8
2	Army Air Force	6		36
3	Private Cargo Ship	2		39,45
4	Naval Ship	2	Construction Materials (rods & cement) / Medicine	518
			(By three Land Cruisers)	
Total 4,50				
				10

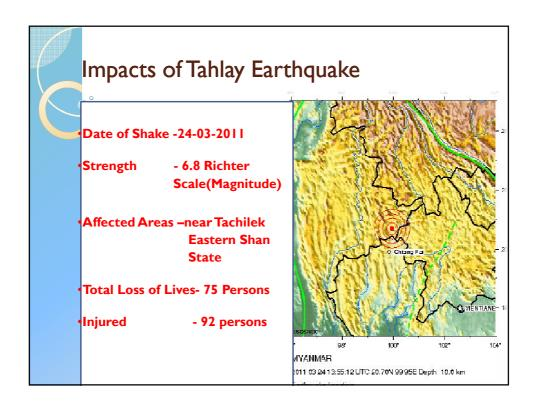




# Why The Impact could be reduced significantly?

- Effective Early Warning System, Public awareness and Preparedness
- Evacuation
- Low Strom surge
- Presence of Natural Barrier like hills and mounds
- Lessons learned from Cyclone Nargis
- Practical application of Standing Order
- Stand-by Arrangement of emergency relief items in RRD's Warehouses





#### Geographical Background

- Shan Plateau is situated behind the Sagaing Fault, the most active fault in Myanmar
- From Kang Tung to the Boarder, there are three small faults called golden triangle faults directing East- East North to Laos and annual or biannual mild quakes of magnitude 4 or 5 are resulted
- Nanma fault, one of the golden triangle faults under 10 km depth caused shallow quake of 6.8 magnitude and 32 km surface rupture




#### Losses and Damages posed by Tahlay Earthquake

Sr. No.	Sector	Loss in Million Kyat
1 2 3	Houses Offices &Industries Religious Buildings	1627.5 367.0 500.0
4	Roads & Bridges	536.8
	Total	3031.3

### Emergency Responses to Tahlay Earthquake in Shan State

- Search and Rescue
- Emergency Medical Care
- Emergency Food and Water Supply
- Shelter Provision
- Household Utensil Supply
- Cleaning the Debris
- Rehabilitation (Physical & Psychosocial)

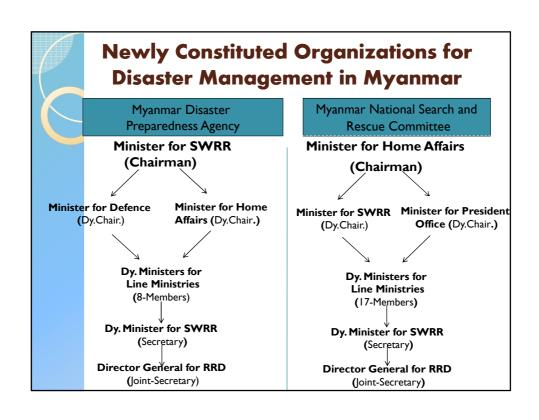


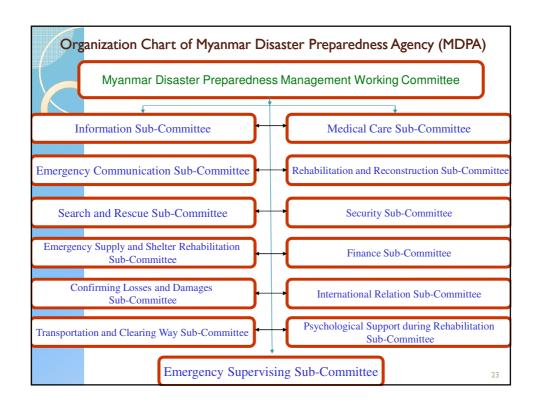
#### Relief Aids Dispatched by MSWRR through Air force and Vehicles

Foodstuff - 5.43 Tons Shelter - 246.50 Tons Personal Items - 4.01 Tons

Total 255.94 Tons

These aids were sent by Forty Army Vehicles and (Y-8) Air Force Five times







## Capacity Building & Public Awareness for the Community

For the background situation of the country; past and present natural disaster outbreaks; Hazard profile of Myanmar being developed

Public awareness programmes

publishing and distributing of IEC materials,

TOTs,

Disaster Management Courses at States & Regions , workshops ,

Capacity Building for Inter-Departmental Officials

Capacity building for local Government officials cooperated with ADRC,

Multiplier Courses for local trainings

Educative Talks on DRR for the local communities



#### **Conclusion**

- Losses of lives could be reduced significantly based on the lessons learnt
- Under the leadership of MDPA, new sub-Committees were organized for more effective mechanism
- Effective relief supplies being distributed to the affected-victims end to end very fast
- Due to the acquired lessons, peoples are highly- aware of preparedness and early warning
- Recovery is ongoing by Stakeholders coordinated with UN Agencies, INGOs, LNGOs and public sectors
- Humanitarian Assistances are being provided for the rehabilitating of the lives of affected communities

#### Way Forwards

- Myanmar is striking for coping the challenges to catch up with the motto of "build back better and safer"
- Actually, it is not a soft way to accomplish the reality of this situation
- However, we are operating disaster management Mechanism with full strength and Response to Natural Disasters with high momentum

# Thank You For Your Attention!