

Regional Disaster Emergency Response Exercise

CASPIAN 2017



Preparing an exercise

The participants will have new skills to assist coping natural disasters in and outside their countries



NATIONAL EMERGENCY SERVICES



INTERAGENCY COOPERATIONS



FAST TRACK LINES IN ENTERING PORTS



BASE OF OPEARTIONS



EMERGENCY RELIEF TEAMS



EXPERTS FOR EVALUATION

BAKU CITY

The capital and commercial hub of Azerbaijan, is a low-lying city with coastline along the Caspian Sea.

Baku is the largest industrial center. It is the place of concentration of ancient oil fields, well-known Oil Stones, unique plant of deep water foundations, high-capacity derrick barges, and modern drilling floating units. It is also famous for developed oil refineries, petrochemical, chemical, light, food, engineering branches of industry, oil equipment production, building materials, instrumentation, electrical engineering and radio electronics, shipbuilding. Baku is a large rail junction and port terminal in the Caspian Sea.

Baku is prone to disasters : EARTHQUAKE, LANDSLIDE, FLOOD

Area: 2,130 km²

Population: 3.936 million



































BASE OF OPERATIONS AND COMMAND







BASE OF OPERATIONS AND COMMAND
































































QUESTIONS?



Presented by Dr. Rashad GASIMZADA

rashad.Gasimzade@fhn.gov.az

+99450 2006911