



Sentinel Asia

-space-based collaborative disaster management platform in the Asia-Pacific region-

Asian Conference on Disaster Reduction (ACDR) 2019
Ankara, Republic of Turkey
25 November 2019

Takanori Miyoshi
Administrator
Satellite Applications and Operations Center (SAOC)
Japan Aerospace Exploration Agency (JAXA)



Satellite images for Disaster Management



Radar images from radar satellites

- 24-hour availability (including nighttime)
- Not affected by weather conditions



- **≻**Borderless
- ➤ Not affected by disasters per se



Photo images from optical satellites

Clarity





APRSAF and Sentinel Asia

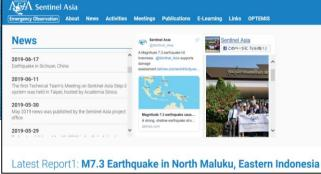




APRSAF-12 REPORT







Sentinel Asia

- Initiative under the Asia-Pacific Regional Space Agency Forum (APRSAF)
- > Established in accordance with the recommendation at APRSAF in Kitakyushu, Japan, co-hosted by MEXT/JAXA



Membership Status



(As of 20 November 2019)

Space Community

APRSAF

Satellite Image

Promotion of Utilization

Capacity Building

of Sentinel Asia STEP-3 (JPTM 2018 Awaji) Sentinel Asia STEP-3 (JPTM 2018 Awaji) Sentinel Asia STEP-3 General Asia STEP-3

JPT Meeting in Awaji, Japan in 2018 Co-organized by ADRC and JAXA (back-to-back with ACDR in Awaji)

SENTINEL ASIA

94 organizations from 28 countries & regions and 16 international organizations
In total: 110 organizations

Joint Project Team (JPT)

International Community

UNESCAP, UNOOSA
ASEAN, AIT and
International Disaster Charter
etc.

International Cooperation

Disaster Reduction Community

ADRC
Member Countries
(31 member countries)

Disaster Information

Utilization (User)





Sentinel Asia's satellite constellation

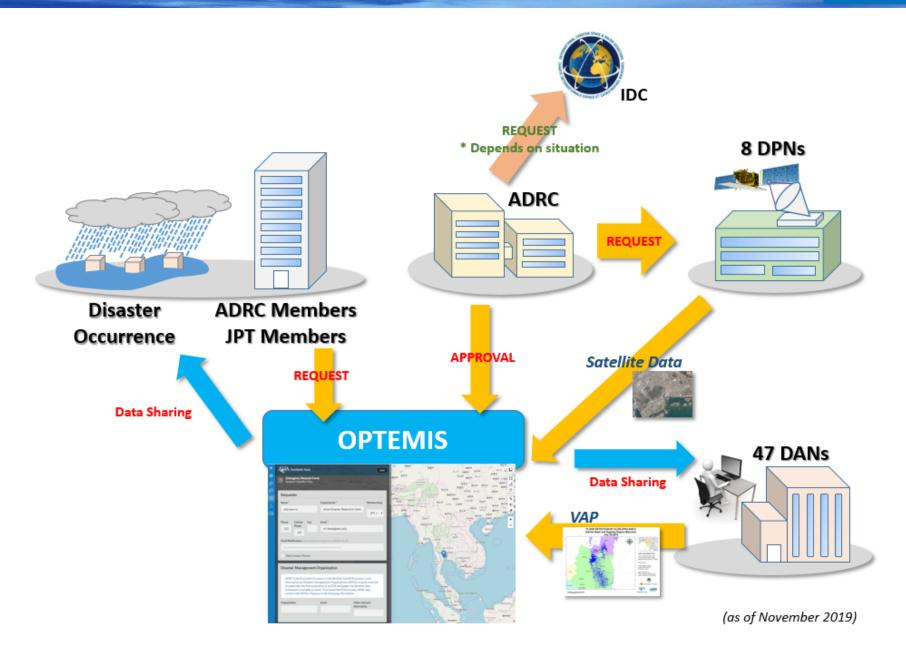






Emergency Observation Flow

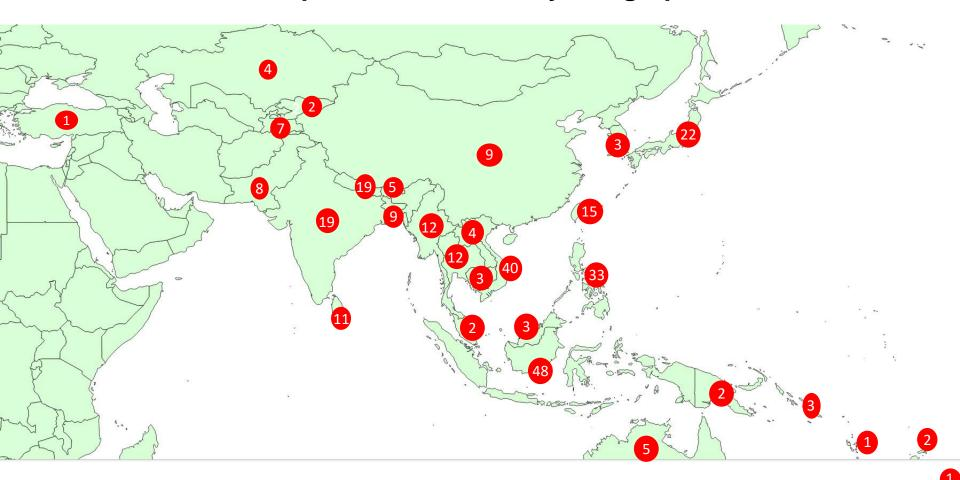








EOR Review, Responded Disasters by Geographical Distribution



30 countries/regions 307 disasters

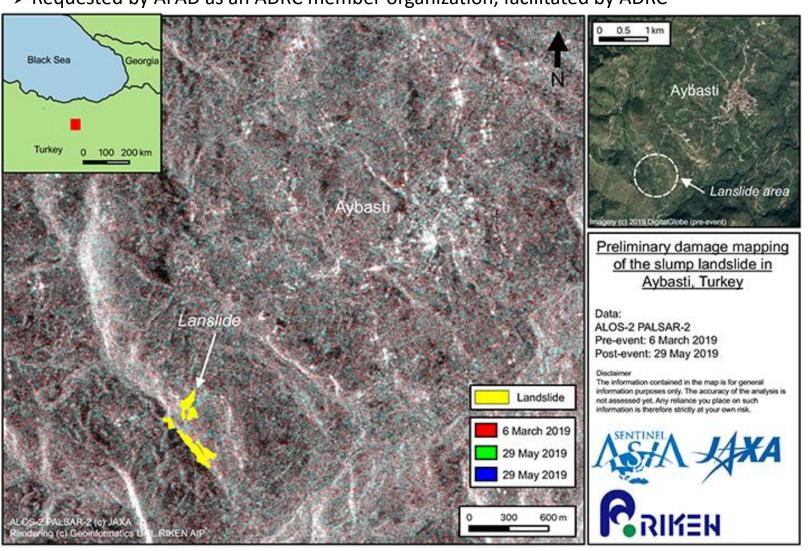
February 2007 - 31 October 2019



The first EOR from Turkey



- ➤ Landslide in Aybasti, Turkey in May 2019
- ➤ The first EOR from Turkey to Sentinel Asia
- ➤ Requested by AFAD as an ADRC member organization, facilitated by ADRC

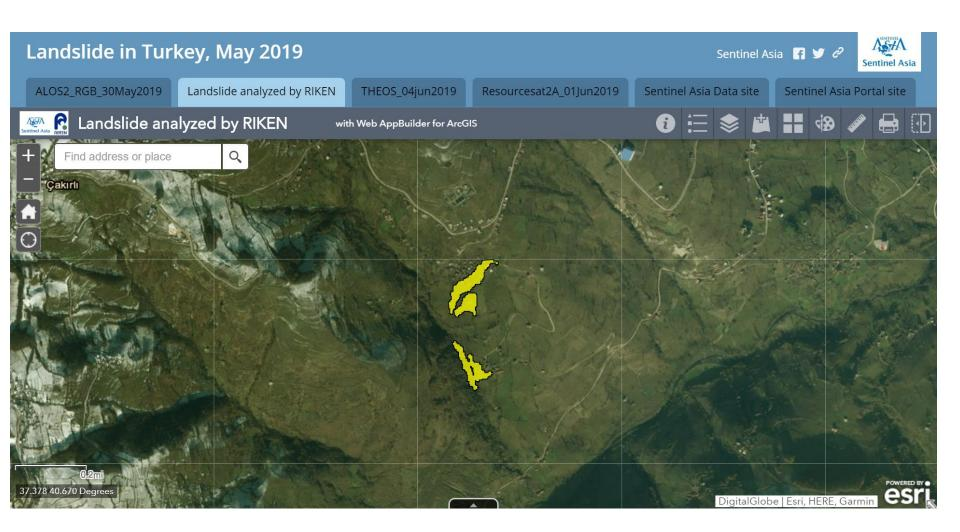




Landslide in Turkey



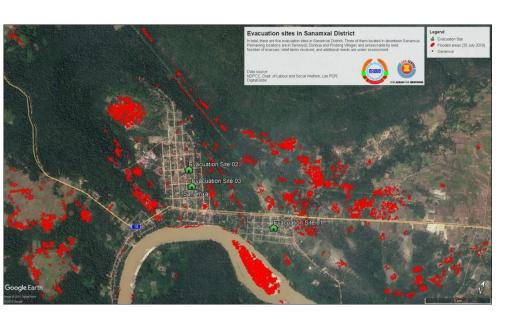
Web GIS-based information







~Use of information provided by Sentinel Asia~ Emergency Response, Relief and Rescue activities supported by the AHA Centre



Overlay of Inundation Areas and Evacuation Sites in Sanamxai District



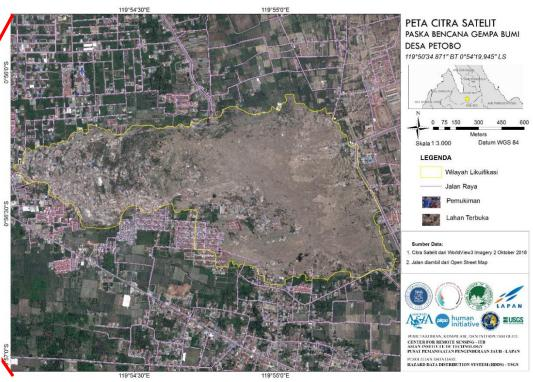
Overlay of Inundation Areas for determining location of Mobile Storage Unit







Army Central Command Station in Sigi.



The damage Map generated from satellite images was used for evacuation.




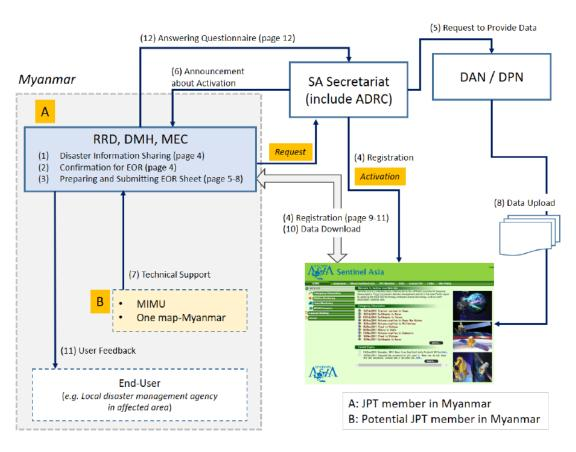
Recent Champion Case Flood in Myanmar, July 2018 - Preparedness



Pre-established Standard Operating Procedure (SOP) for Sentinel Asia

Established by disaster management authorities in Myanmar, supported by ADRC and JAXA





(Example) Myanmar Version

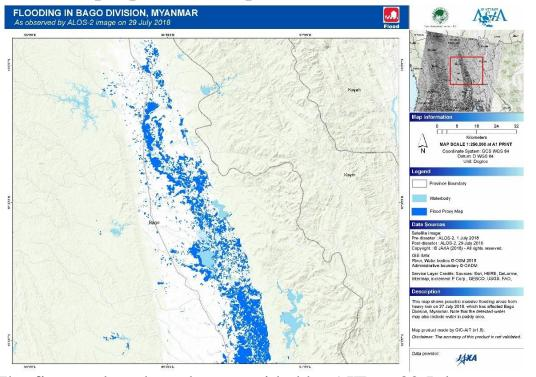


Recent Champion Case Flood in Myanmar, July 2018 – prompt response



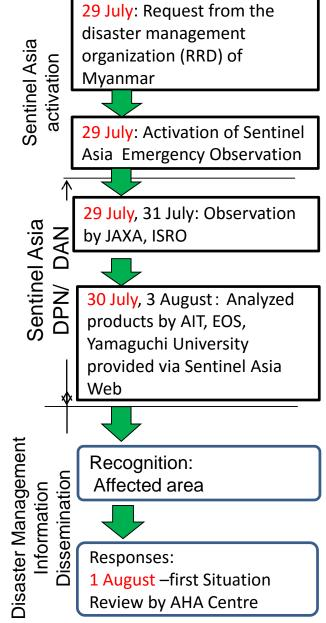
Floods in Myanmar, July 2018

Taninthayi Township, Myeik District in Taninthayi Region, was flooded as monsoon rains led the water level of the local river rise above the danger level, affecting many homes, lakes and wells in the villages and towns. Reportedly more than 100,000 were affected and more than 16,000 people were displaced.



The first analyzed product provided by AIT on 30 July

Courtesy: AIT






Recent Champion Case Flood in Myanmar, July 2018 – recovery




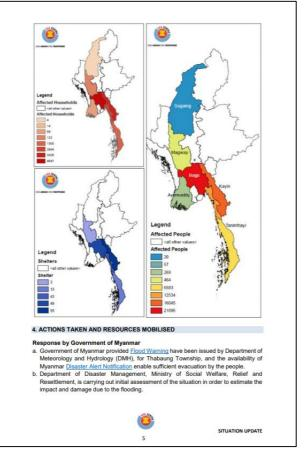
The first "Situation Update"

published by AHA Centre on 1 August 2018

- Detailed assessment of damages
- > Dissemination on the estimated needs for humanitarian support
- Supports from the international community were made available









Link between the Sendai Framework and Sentinel Asia



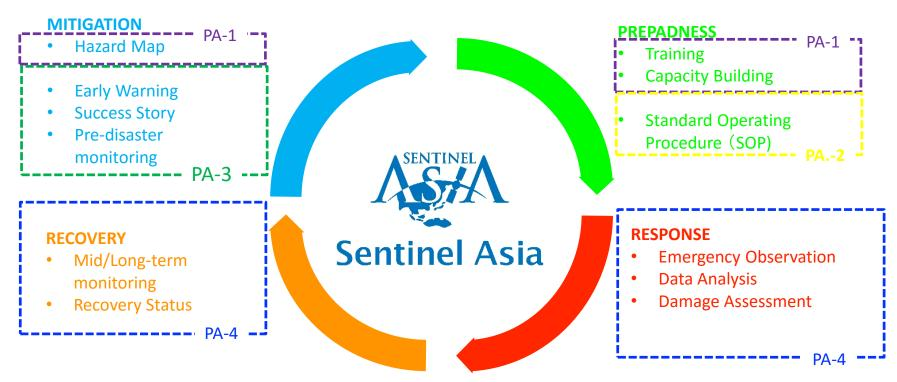
Four specific priorities for action;

<u>Priority Action-1(PA-1)</u>; Understanding disaster risk

Priority Action-2(PA-2); Strengthening disaster risk governance to mange disaster risk

<u>Priority Action-3(PA-3)</u>; Investing in disaster risk reduction

<u>Priority Action-4(PA-4)</u>; Enhancing disaster preparedness for effective response and to "Build Back Better" in recovery, rehabilitation and reconstruction.





Sentinel Asia's presence at the UNDRR community



~UNDRR Global Platform High-Level Panel presented by the President of JAXA~

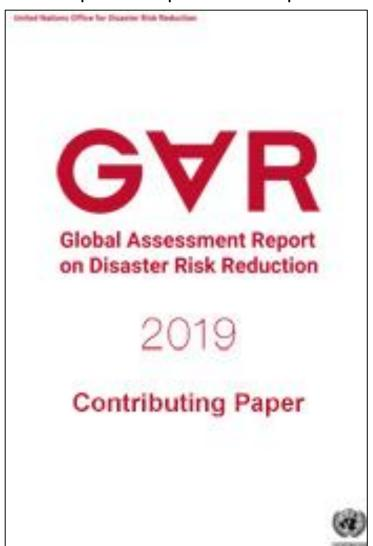




Sentinel Asia's presence at the UNDRR community



- Sentinel Asia's paper "Development of Sentinel Asia as a Platform to Facilitate Space-Based Technology Application to Disaster Management Operations"
- Co-authored by ADRC and JAXA
- Accepted and published as part of Global Assessment Report (GAR) by UNDRR



Development of Sentinel Asia as a Platform to Facilitate Space-Based

Technology Application to Disaster Management Operations

Koji Suzuki, Makoto Ikeda,

Asian Disaster Reduction Center

Shiro Kawakita,

Japan Aerospace Exploration Agency, Satellite Applications and Promotion Center



ADRC membership and JPT membership





	ADRC members	JPT members
Emergency observation requests	♦	$ \checkmark $
Participation in JPT meetings		<
Training/capacity-building opportunities		<



JPTM2019 in Bangkok

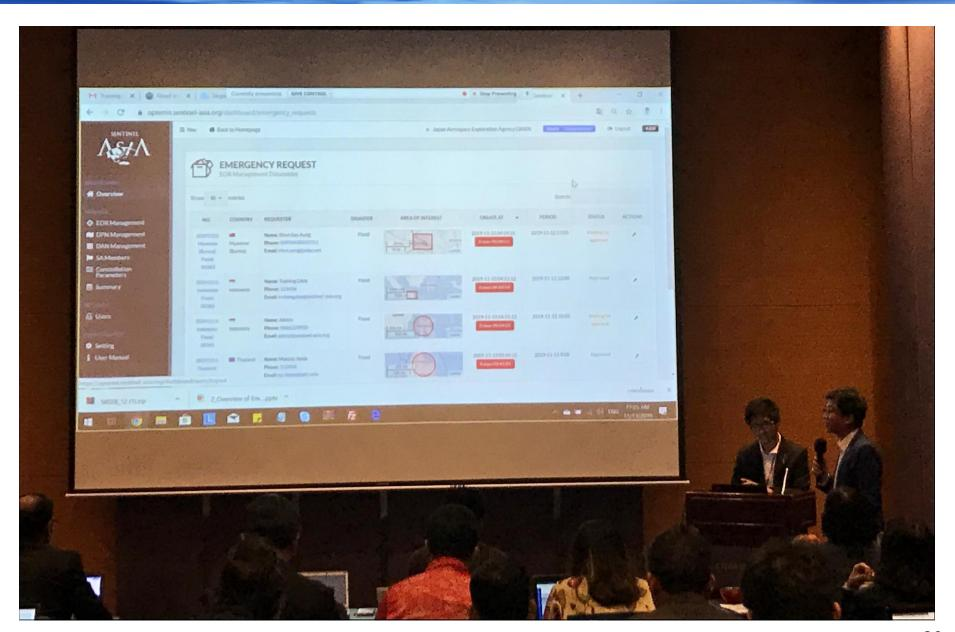


- ➤ Co-organized by the Asian Disaster Preparedness Centre (ADPC) and JAXA
- ➤ Hosted by ADPC in Bangkok, from 12 to 14 November 2019






Training Workshop (during the JPTM2019)





Training Workshop (during the JPTM2019)







If you would like to collaborate more closely with Sentinel Asia,

please contact the Executive Secretariat (JAXA) at sa-secretariat@restec.or.jp to be a JPT member as well!