Integrated Emergency Management System (Uttarakhand State, India)

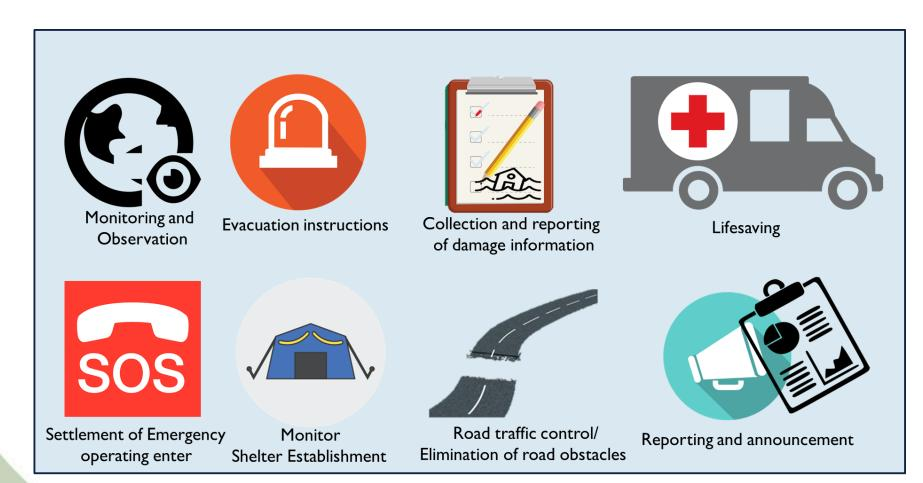
Manzul K. Hazarika, Ph.D.

Director, Geoinformatics Center Asian Institute of Technology <u>manzul@ait.asia</u>





Functions of the System

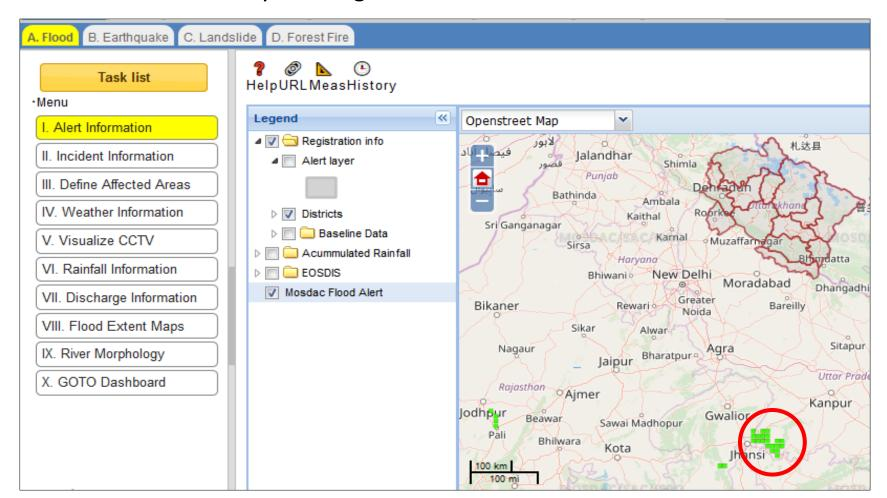






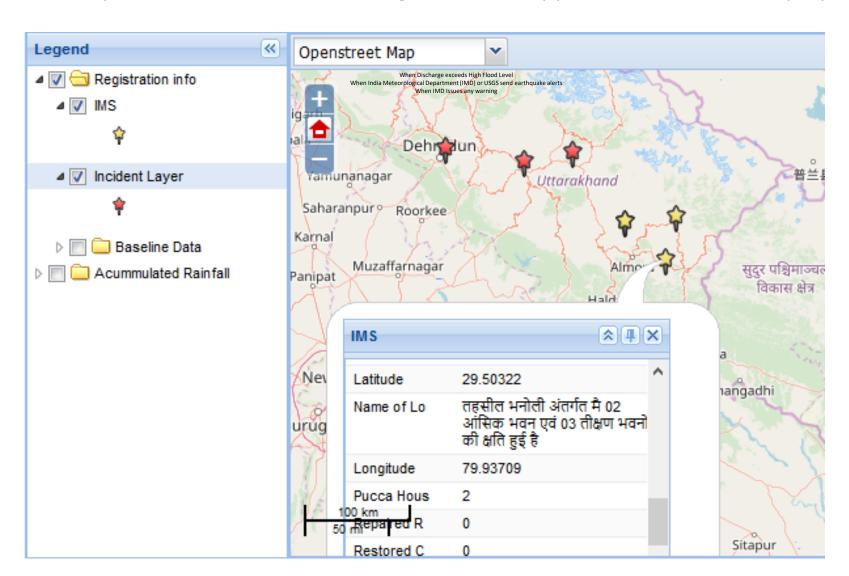
Monitoring & Observation (M&O) – Automatic Alerts

- When Discharge exceeds High Flood Level
- When India Meteorological Department (IMD) or USGS send earthquake alerts
- When IMD Issues any warning

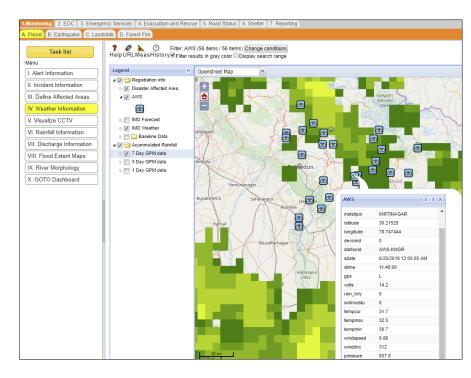


M&O - Incident Reporting from Field

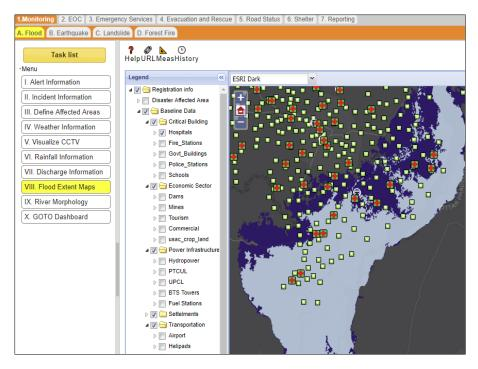
Incident reported from the field through a mobile app. is recorded and displayed



M&O - Satellite Based Rainfall and Modelled Flood Map

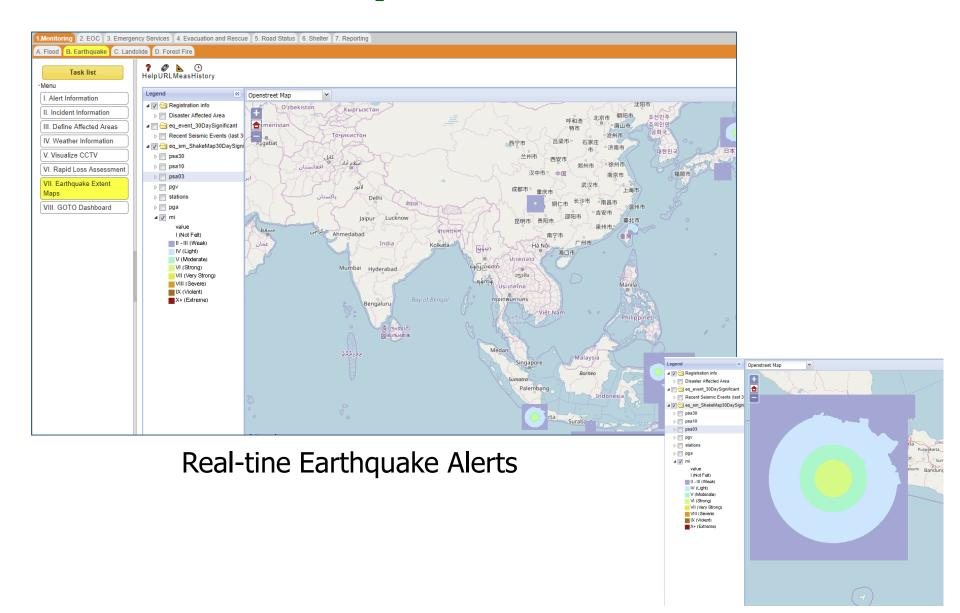


Near Weal-time Satellite-based Rainfall



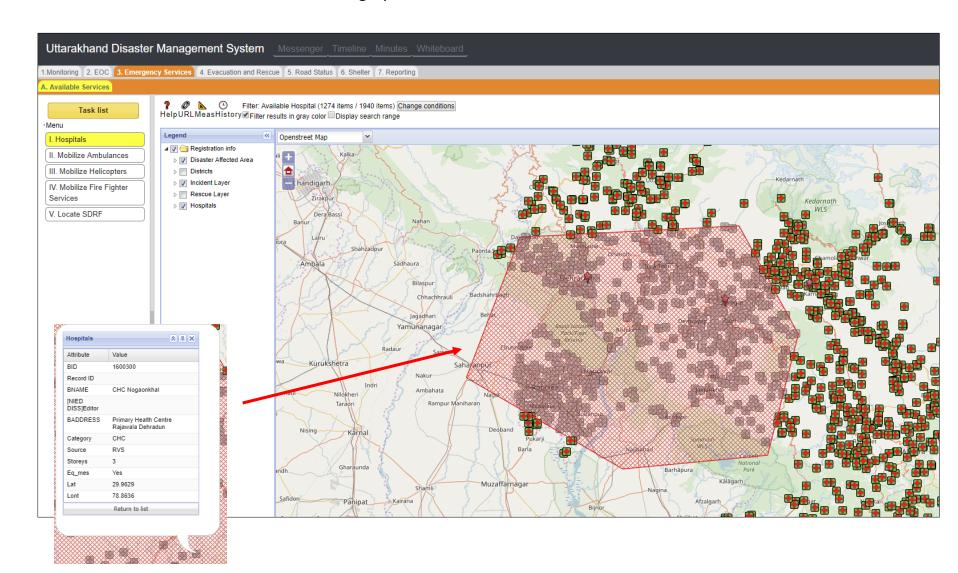
Modelled Flood Map

M&O – Earthquake Alerts

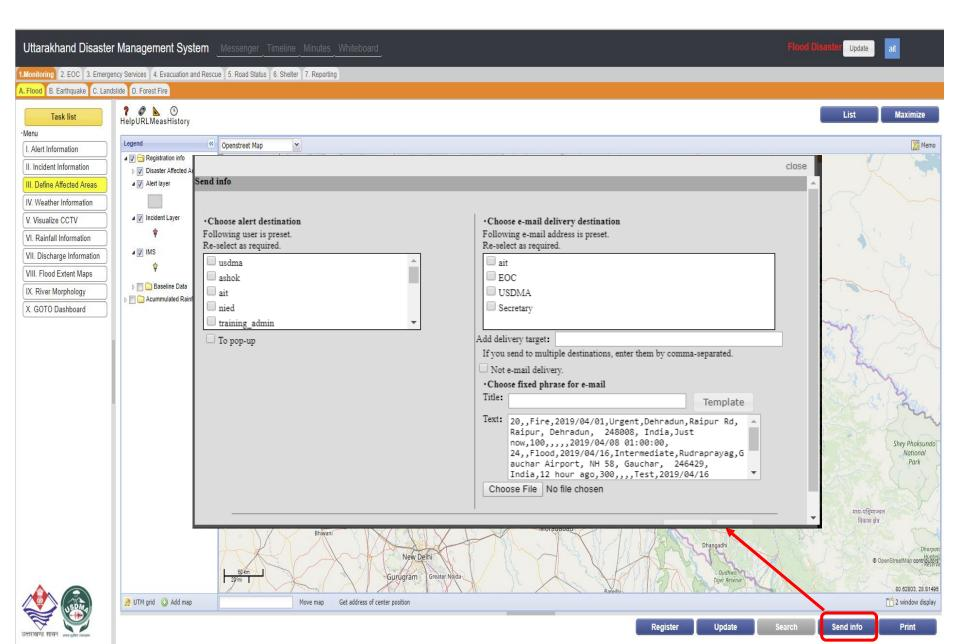


M&O – Define the Area of Interest

Resources within affected area is marked as grey and attributes of the features can be studied



Communication Facilities – Emailing System

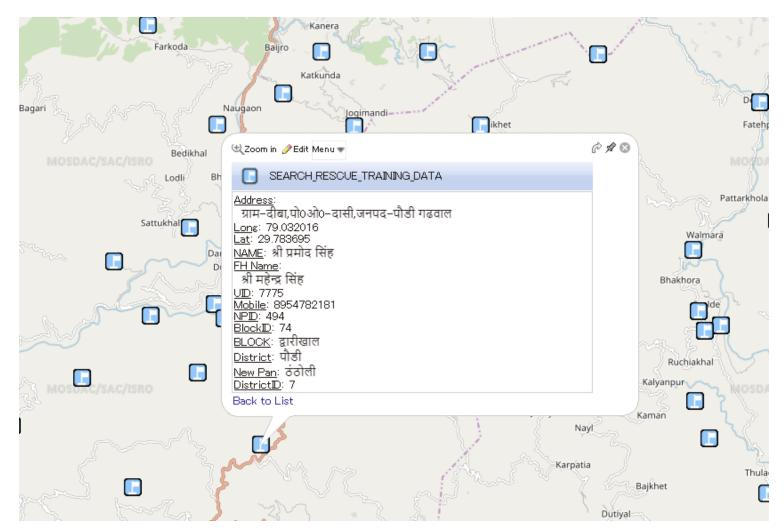


Communication Facilities – Social Media (Twitter)

Users can tweet through a twitter account registered in the system.

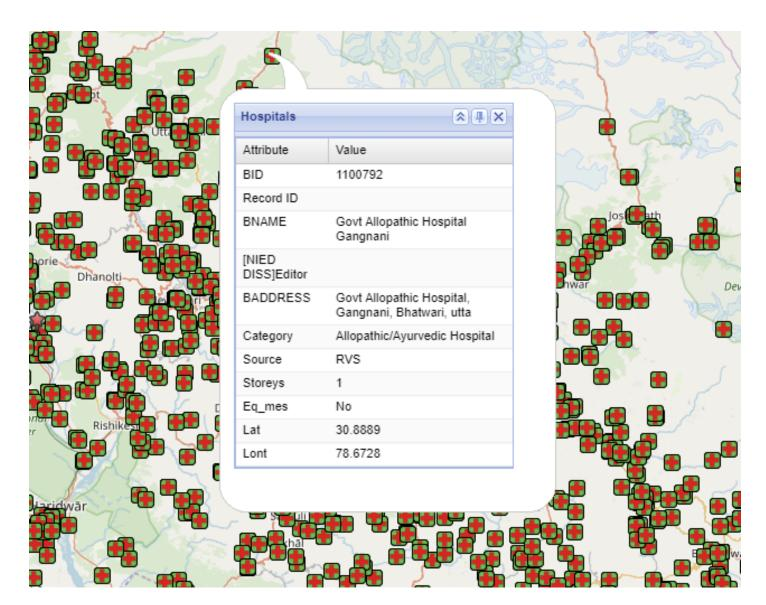
Send confirma
·Text for Twit
Template:
Text:
·Confirmation
Text:

Location and Contact Details of Govt. Officials and Volunteers



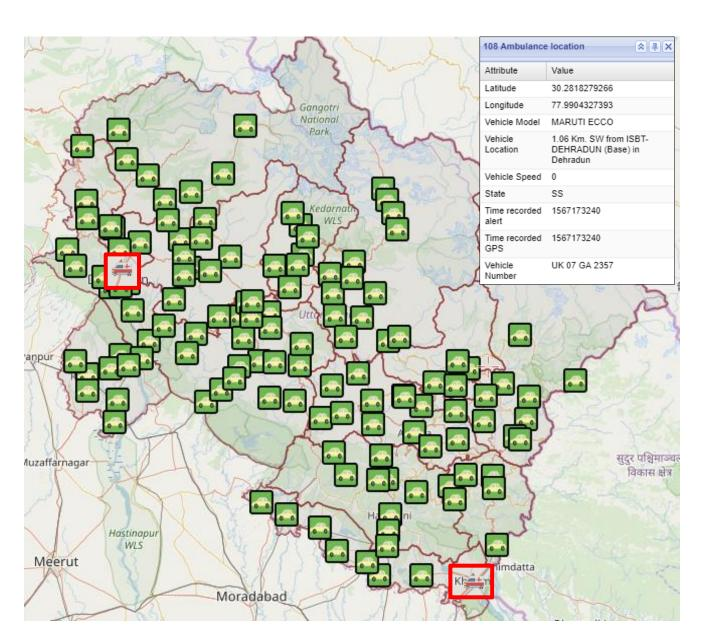
756 trained volunteers' contact in Uttarakhand have been integrated in system

Location of Hospitals/Health Centers



Information of 1,940 hospitals (allopathic and Ayurvedic), CVC, CHC, PHC, combined hospitals, district hospitals, clinics, subhealth care centers, Trauma centers have been included in the system.

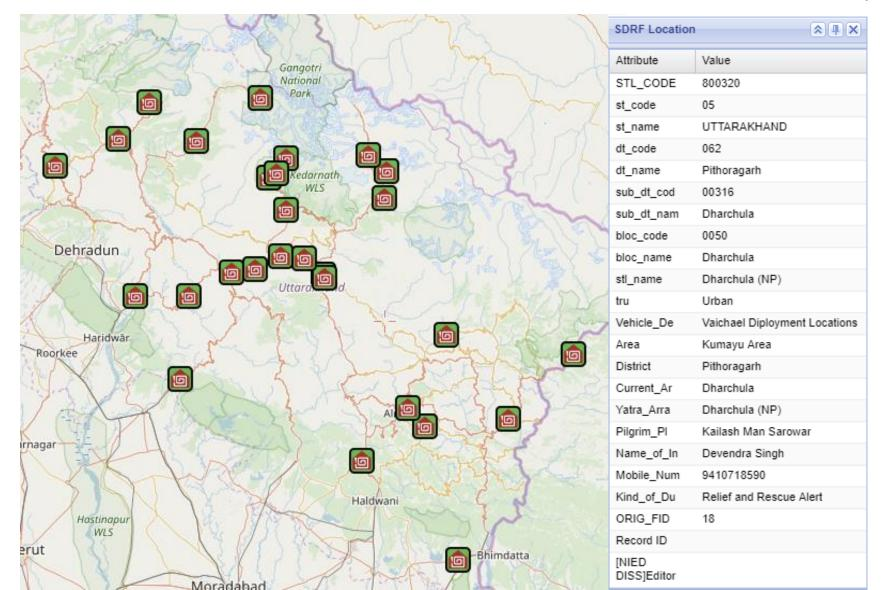
Locations of Ambulances



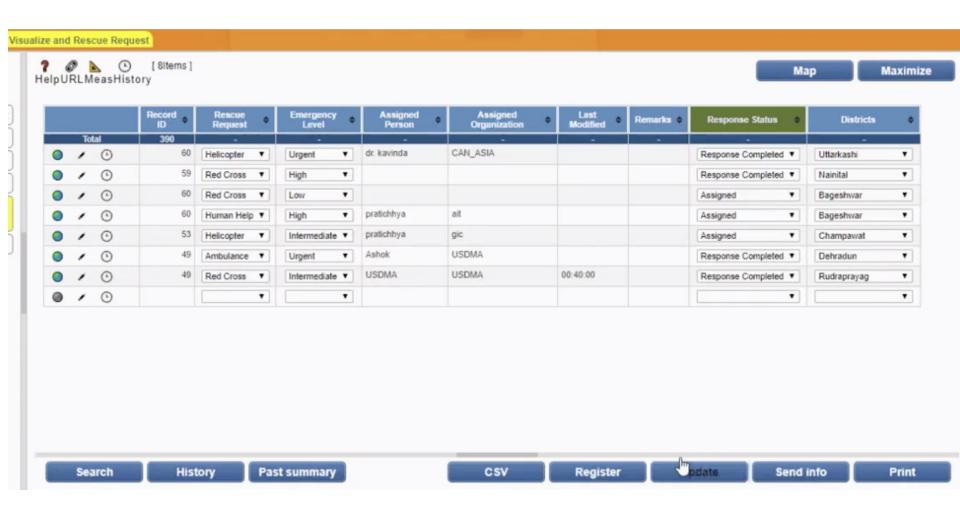
141 ambulance station with real-time locations of the GPS-mounted ambulances are updated in every 15 minute, which can be seen in the system.

Location SDRF Bases

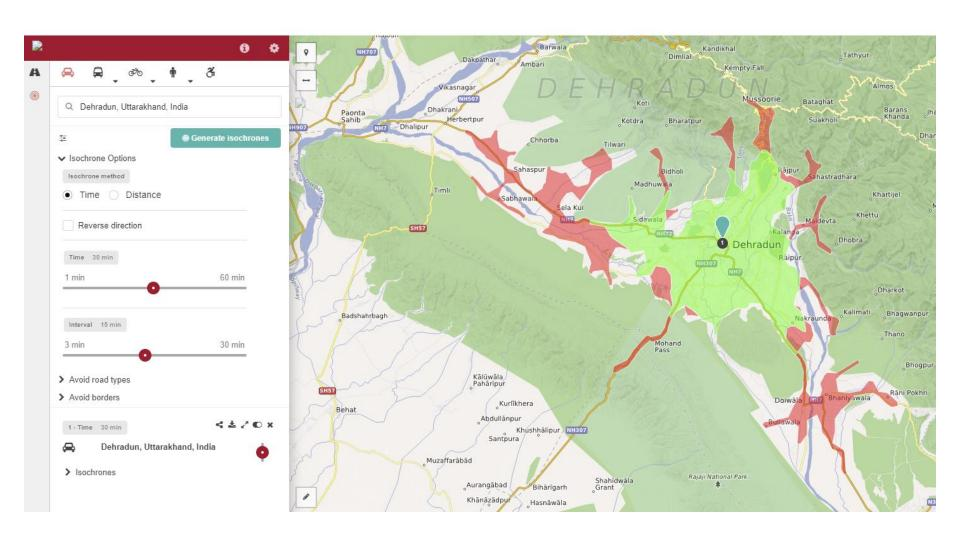
Detail information on the SDRF bases and their locations are available in the system



Management of Rescue Requests



Time Required to Arrive at a Location



Management of Shelters

Locations of Shelters

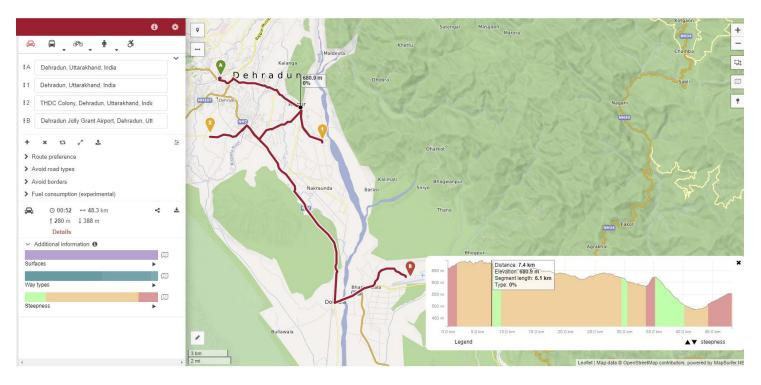
23,931 shelters and their locations have been included in the system.

← → → [1-101/23,931ltems 1/240display page]							
	Prescript facility \$	SCHOOL_NAM \$	\$CHOOL_TYP \$	Status			
Total	8		-	-			
/ O	Checked	ITI Sadar Kavrela	Ш	Not Established			
/ ©	Checked	Govt. Degree college chaukhtia Almora C Block	Degree college	Not Established			
• 🗸 🕒		Govt. Degree college chaukhtia Almora B Block	Degree college	Established			
• 🗸 🕒	Checked	Govt. Degree college Chaukhtia Almora A Block	Degree college	Not Established			
• 🗸 🕒	Checked	Rajkiya mahavidyalaya Lamgada, Back side buildind	University	Established			
• 🗸 🕒		Rajkiya Mahavidyalaya Lamgada, classrooms ,Almora	University	Established			
• 🗸 🕒	Checked	Rajkiya Mahavidyalaya Lamgada, old building, Block A Almora	University	Established			
• 🗸 🕒	Checked	Government Degree College Dug Nakuri, Bageshwar	Degree college	Established			
• 🗸 🕒	Checked	Degree College, Kapkot, Bageshwar, 1800089	Degree college	Established			
• 🗸 🕒	Checked	Degree College, Kapkot, Bageshwar, 1800089	Degree college	Established			
• 🗸 🕒		WORKSHOP ITI KAPKOT	ΙΠ				
• 🗸 🕒		ITI , Kapkot	ΙΤΙ				
) / O		ITI Office Kanda, Education Building	ш				

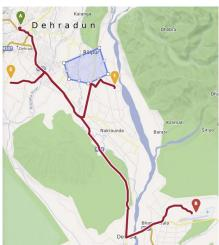
Facilities in Shelters

Food Stock Status	Blanket Status 💠	Tent Status ♦	Number of Tent 💠	Temporary Toilet 🔷	SCHOOL_NAM ♦
-	-	-	42550.00	-	-
Shortage	Extremely Shortage	Shortage		Available	ITI Sadar Kavrela
No problem	Extremely Shortage	Extremely Shortage	10	Not Available	Govt. Degree college chaukhtia Almora C
Shortage					Govt. Degree college chaukhtia Almora B
					Govt. Degree college Chaukhtia Almora A
Extremely Shortage					Rajkiya mahavidyalaya Lamgada, Back si
					Rajkiya Mahavidyalaya Lamgada, classro
					Rajkiya Mahavidyalaya Lamgada, old buil

Management of Roads and Re-routing of Traffic



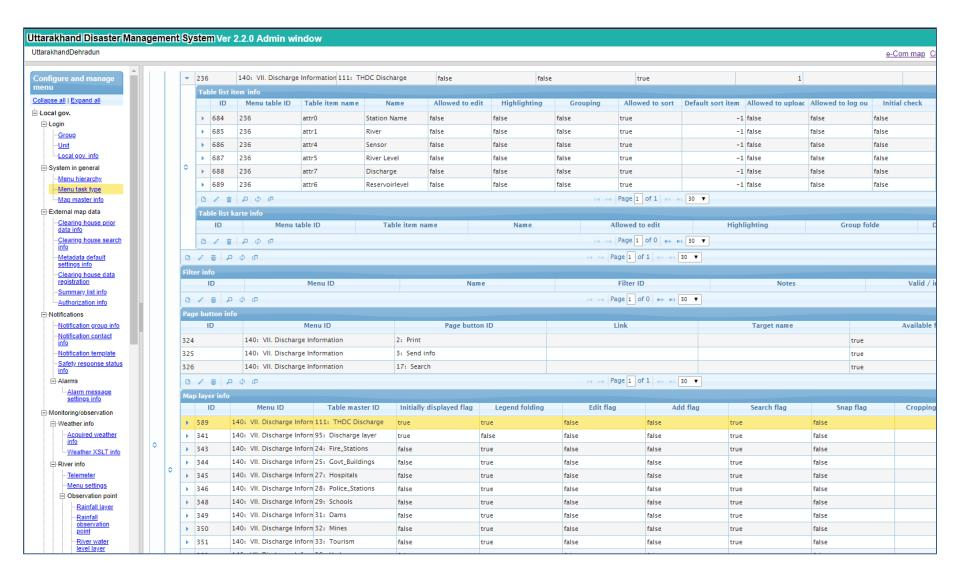




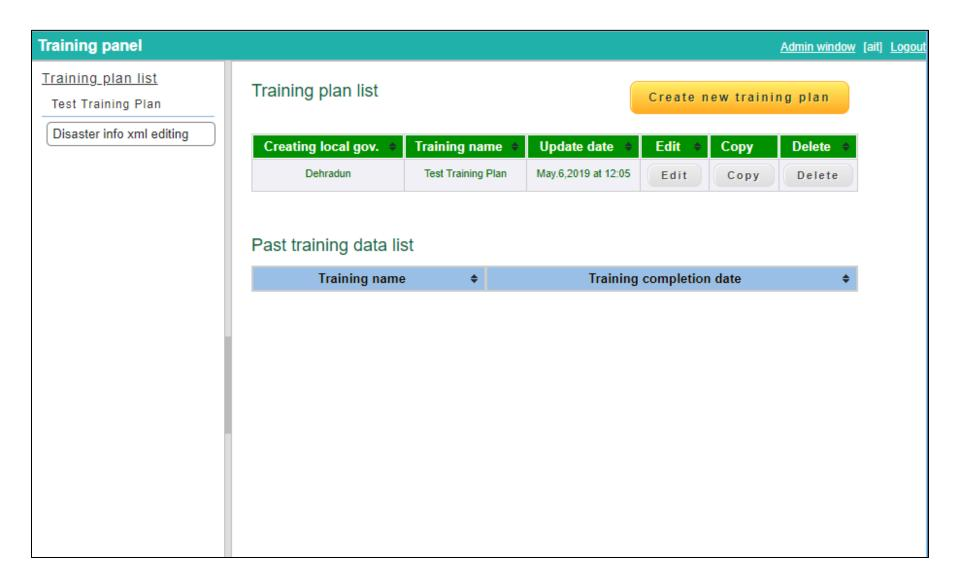
Report Generation

令和元 ▼ Year 10 ▼ Month 11 ▼ Day 10 ▼ Hour 49 ▼ minutes point in time info Display									
	lo. 4 format (1st)				Reporting date and time			Oct.11,2019 at 10:10	
(Disaster Ove	(Disaster Overview immediate report) Fire Defense Agency receive name:			.	Prefectures			Nepal	
Disaster name				ī	Municipalities (fire department HQ name)			lalitpur	
test	(No Depart)			1	Rapporteur name				
	Occurrence location					Occurrence date and time	Jul.11	,2019 at 12:07	
Disaster overview									<u>//</u>
Damage situation	Casualties	Deaths Injured	0 People 0 People	Unknown 0 P Tota(0 People	eople	House	0	Building ly destroyed Building	Partial damage 0 Building Inundation above floor 0 Building
				-					
	Disaster response HO Installation condition	Q ,etc.	(Local prefectura Nepal	l gov.)		(City) Lalitpur City			
Situation of emergency									

Inbuilt Facilities – Easy to Add New Menu to the System (No. Programming Required)



In-build Training Planning Tool



Voice Messaging






"The flood level has rinsed. Please adopt safety measures."

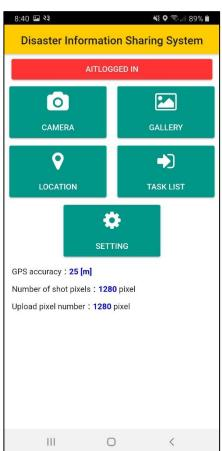


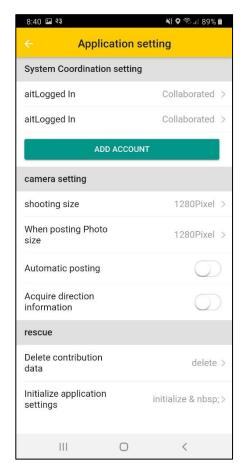
Voice message to list of phone numbers

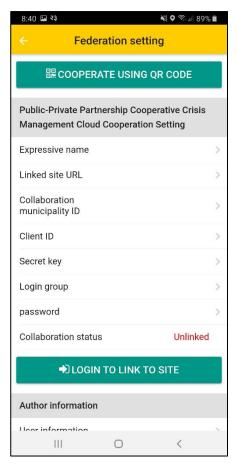
Authorized Mobile Application

post-appli authorized QR

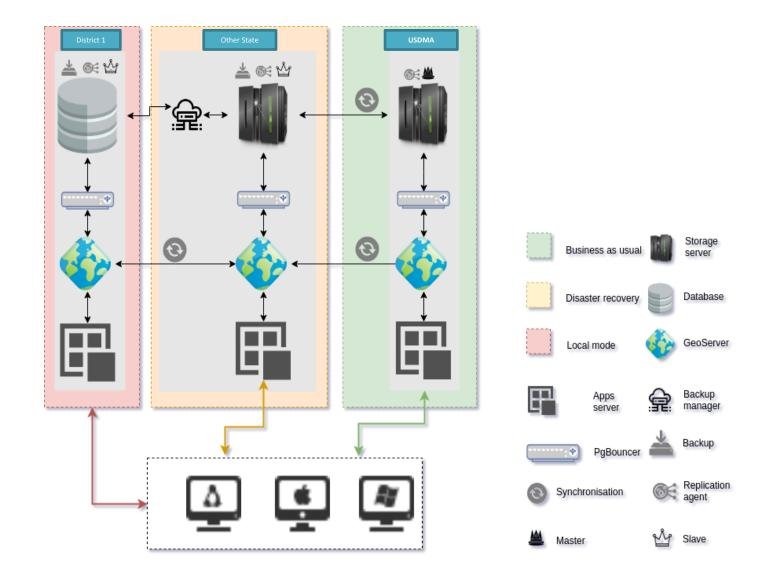








Inbuilt Facilities – BCP



Thank you for your kind attention

